

NOTES

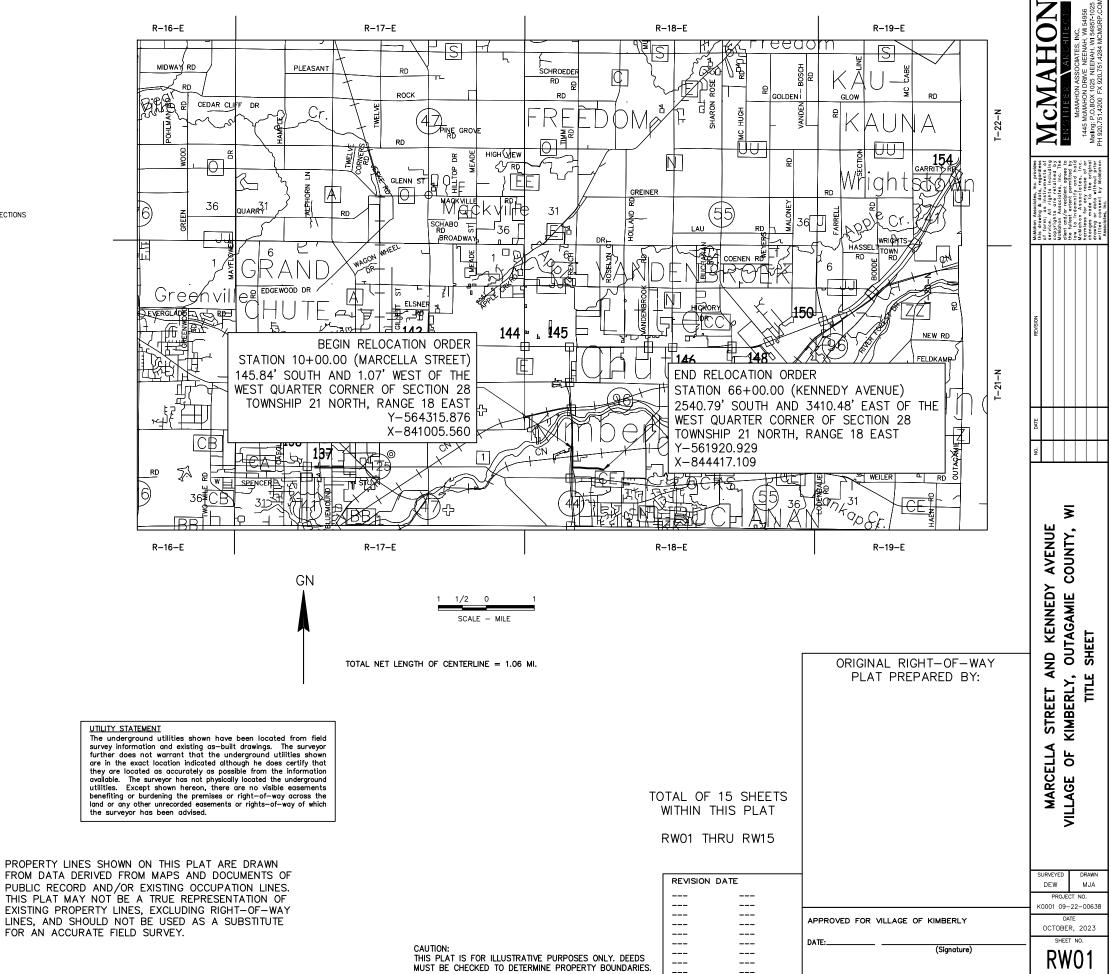
COORDINATES AND BEARINGS SHOWN ON THIS PLAT ARE REFERENCED TO THE WISCONSIN COUNTY COORDINATE SYSTEM, OUTAGAMIE COUNTY ZONE, NAD 83 (1991) ADJUSTMENT. THE COORDINATES SHOWN ARE GROUND COORDINATES AND ARE TO BE USED AS GROUND VALUES ON THIS PLAT.

THE REFERENCE LINE AS SHOWN ON THIS PLAT IS DEFINED WITH COURSES REFERENCED TO U.S. PUBLIC LAND SURVEY SYSTEM.

EXISTING RIGHT-OF-WAY ESTABLISHED FROM FIELD LOCATED MONUMENTATION, PREVIOUS SURVEYS AND CURRENT PROPERTY DEEDS.

THIS PLAT HAS BEEN PREPARED FOR PURPOSES OF OBTAINING TEMPORARY LIMITED EASEMENTS AREAS FOR NEW ROAD CONSTRUCTION PURPOSES

A TEMPORARY LIMITED EASEMENT (TLE) IS A RIGHT FOR CONSTRUCTION PURPOSES, AS DEFINED HEREIN, INCLUDING THE RIGHT TO OPERATE NECESSARY EQUIPMENT THEREON, THE RIGHT OF INGRESS AND EGRESS, AS LONG AS REQUIRED FOR SUCH PUBLIC, PURPOSE, Including THE RIGHT TO PRESERVE, PROTECT, REMOVE, OR PLANT THEREON ANY VEGETATION THAT THE HIGHWAY AUTHORITIES MAY DEEM DESIRABLE. ALL (TLES) ON THIS PLAT EXPIRE AT THE COMPLETION OF THE CONSTRUCTION PROJECT FOR WHICH THIS INSTRUMENT IS GIVEN. TLE AREAS ARE TO THE FACE OF THE BUILDING FOR SLOPING, NOT WITHIN THE BUILDING.

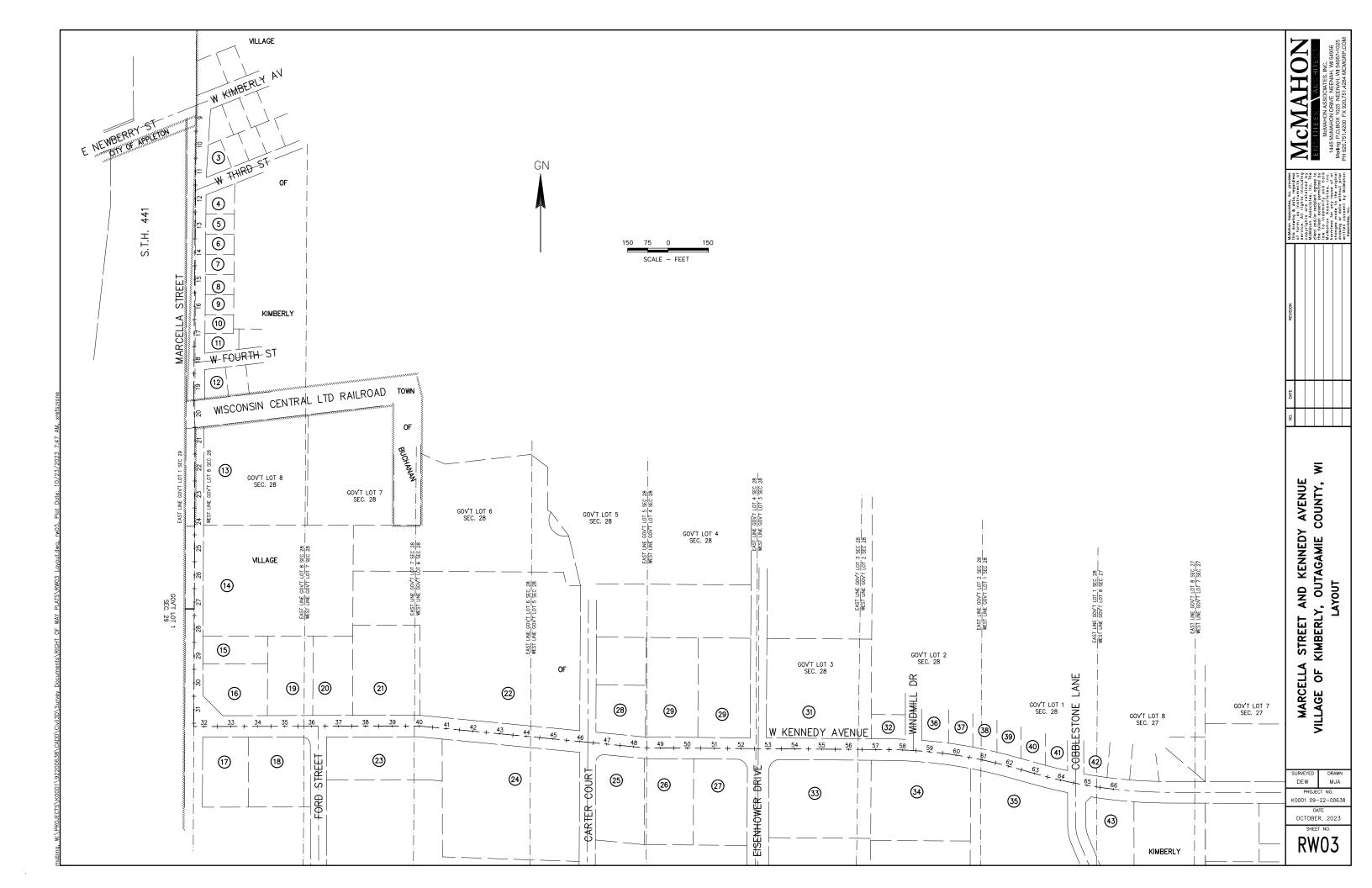


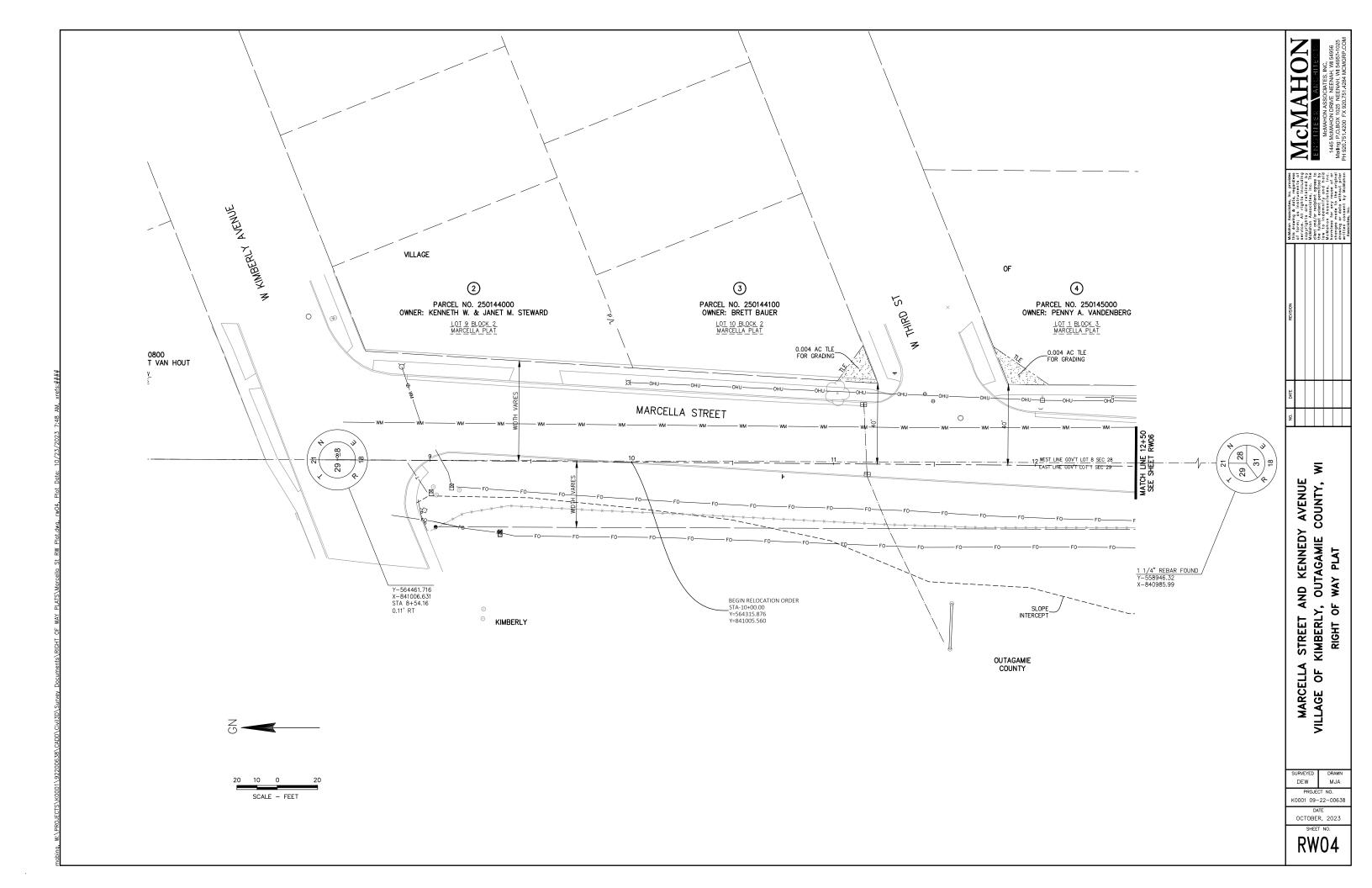
Owner's names are shown for reference purposes only and are subject to change prior to the transfer of land interests to the Village.

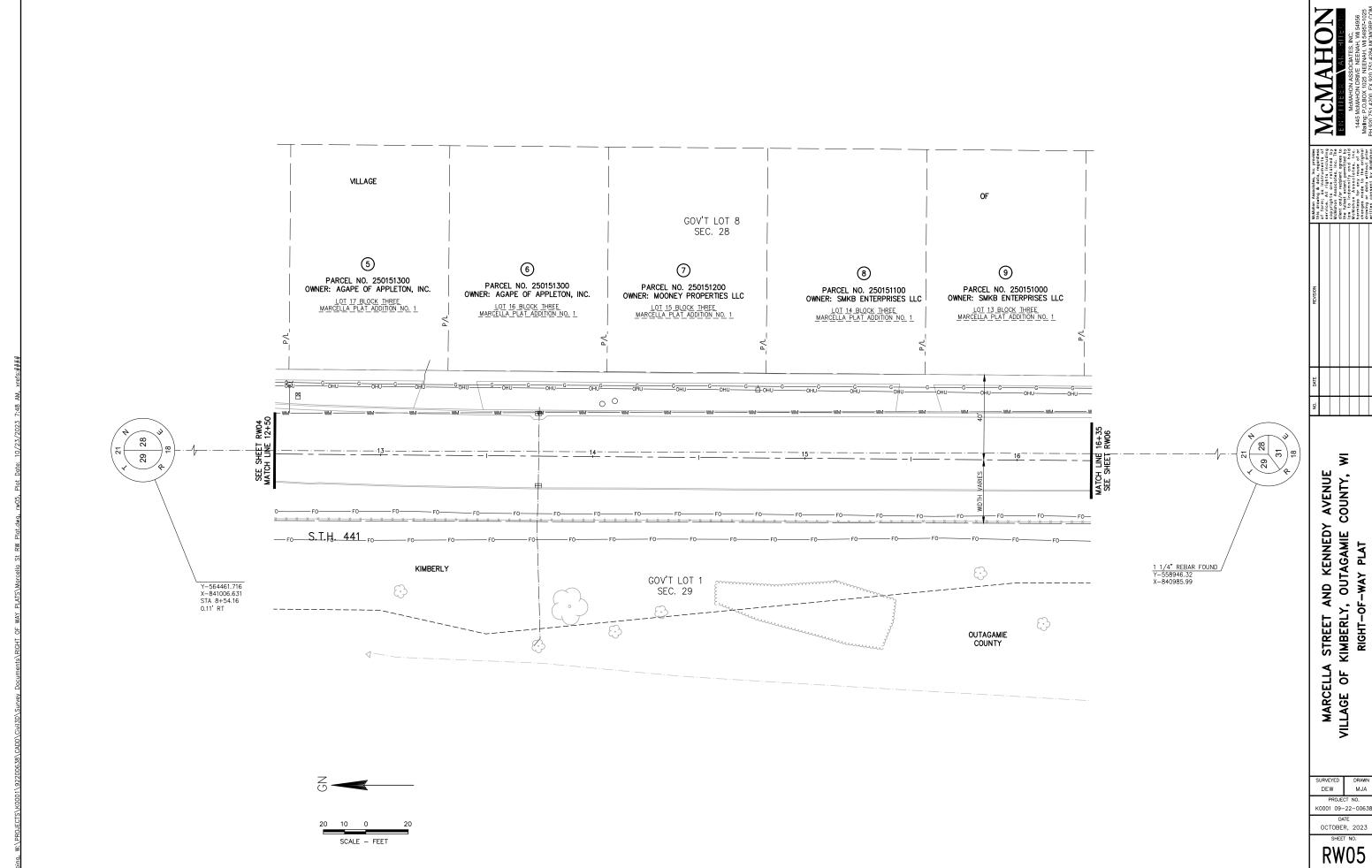
₹

SURVEYED DRAWN
DEW MJA
PROJECT NO.
K0001 09-22-00638
DATE
OCTOBER, 2023

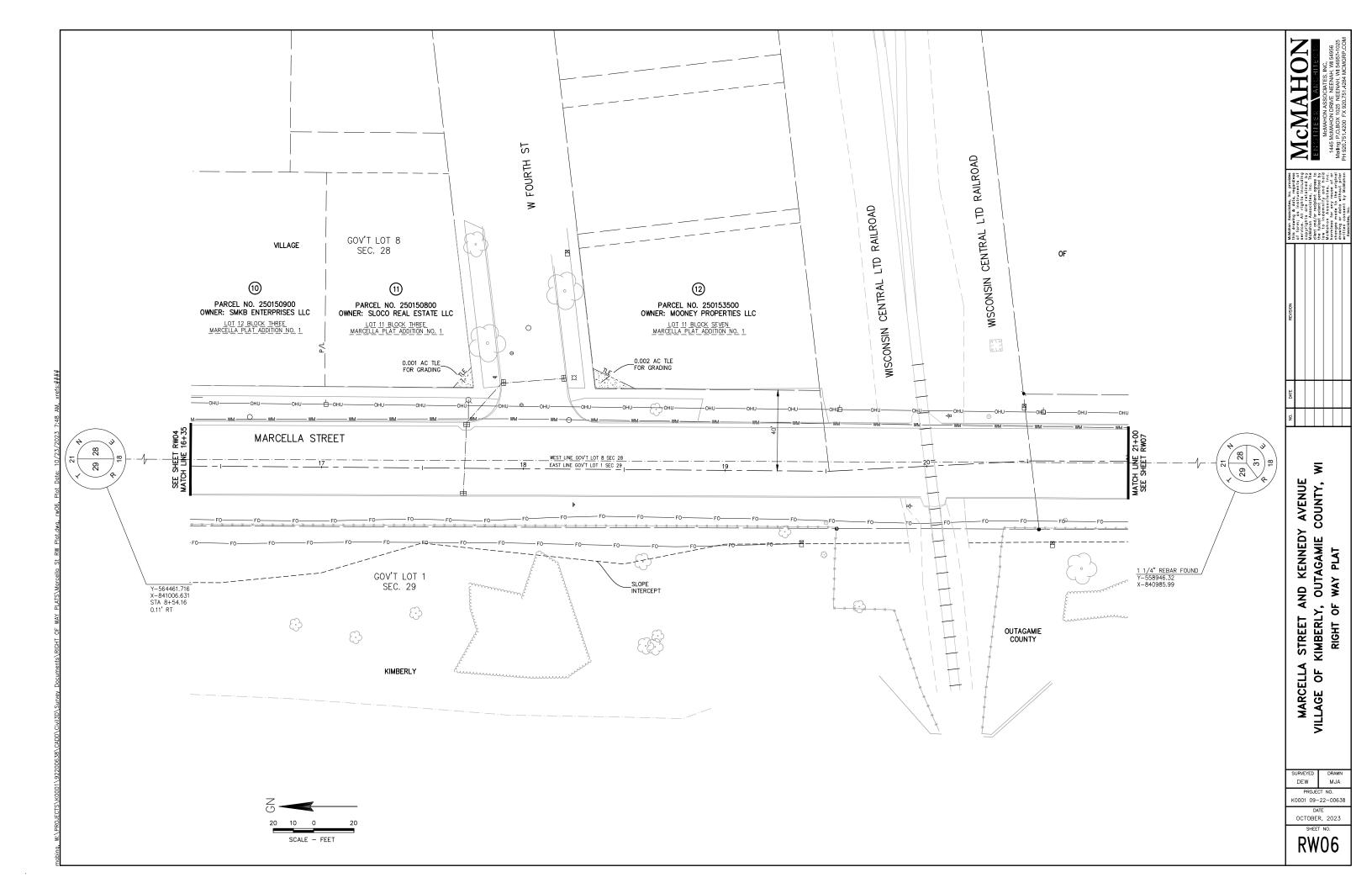
RW02

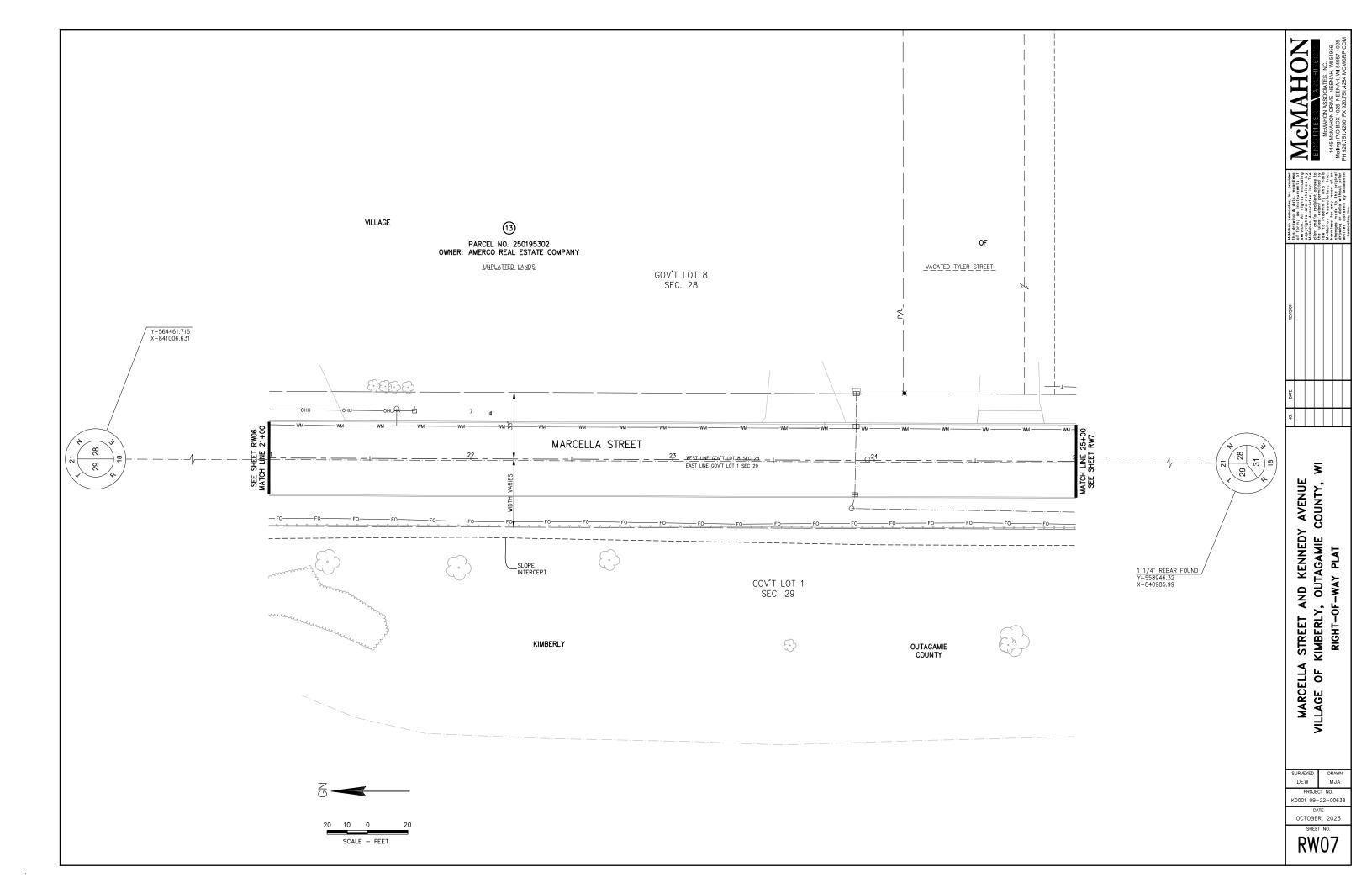


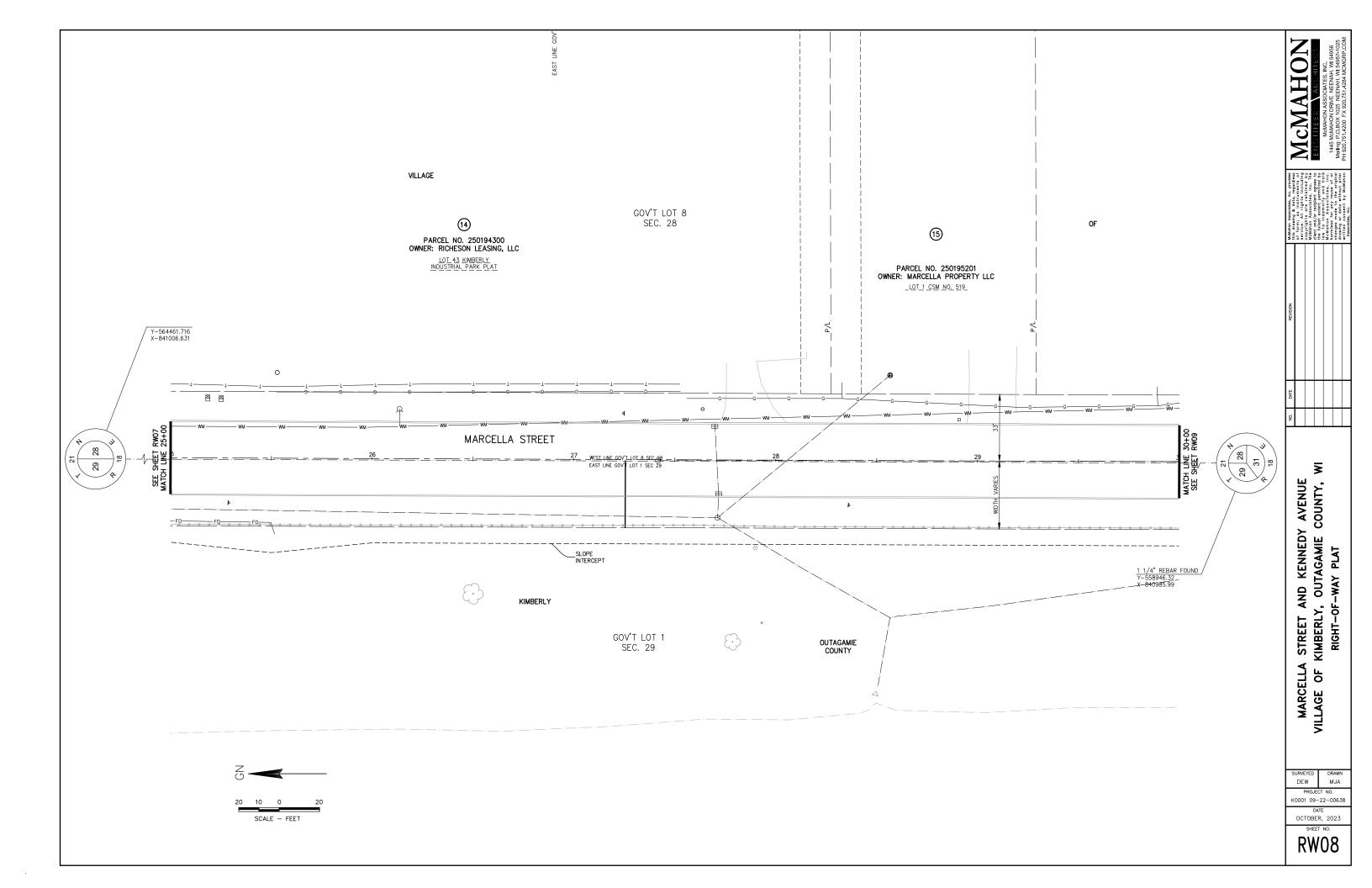


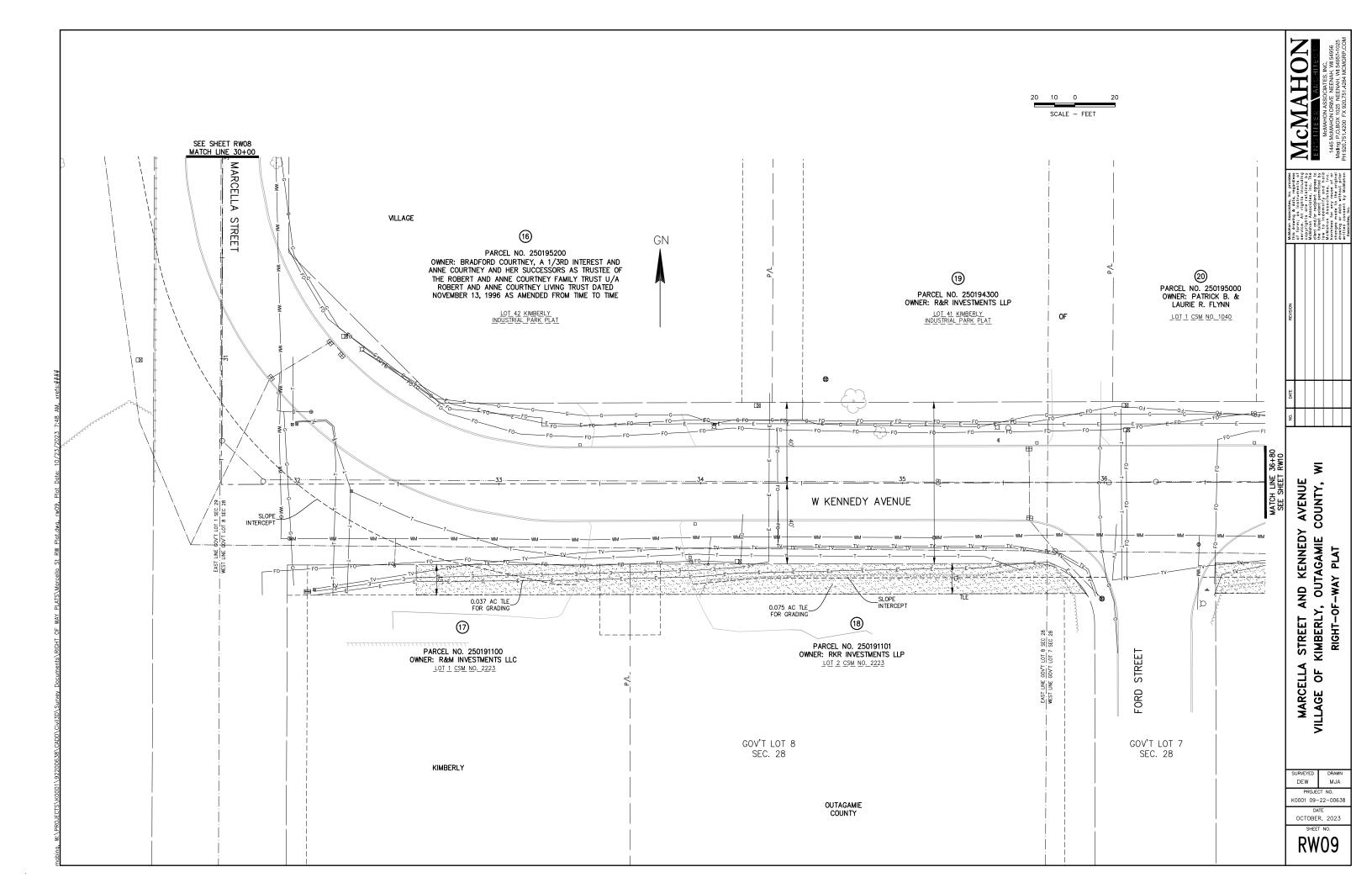


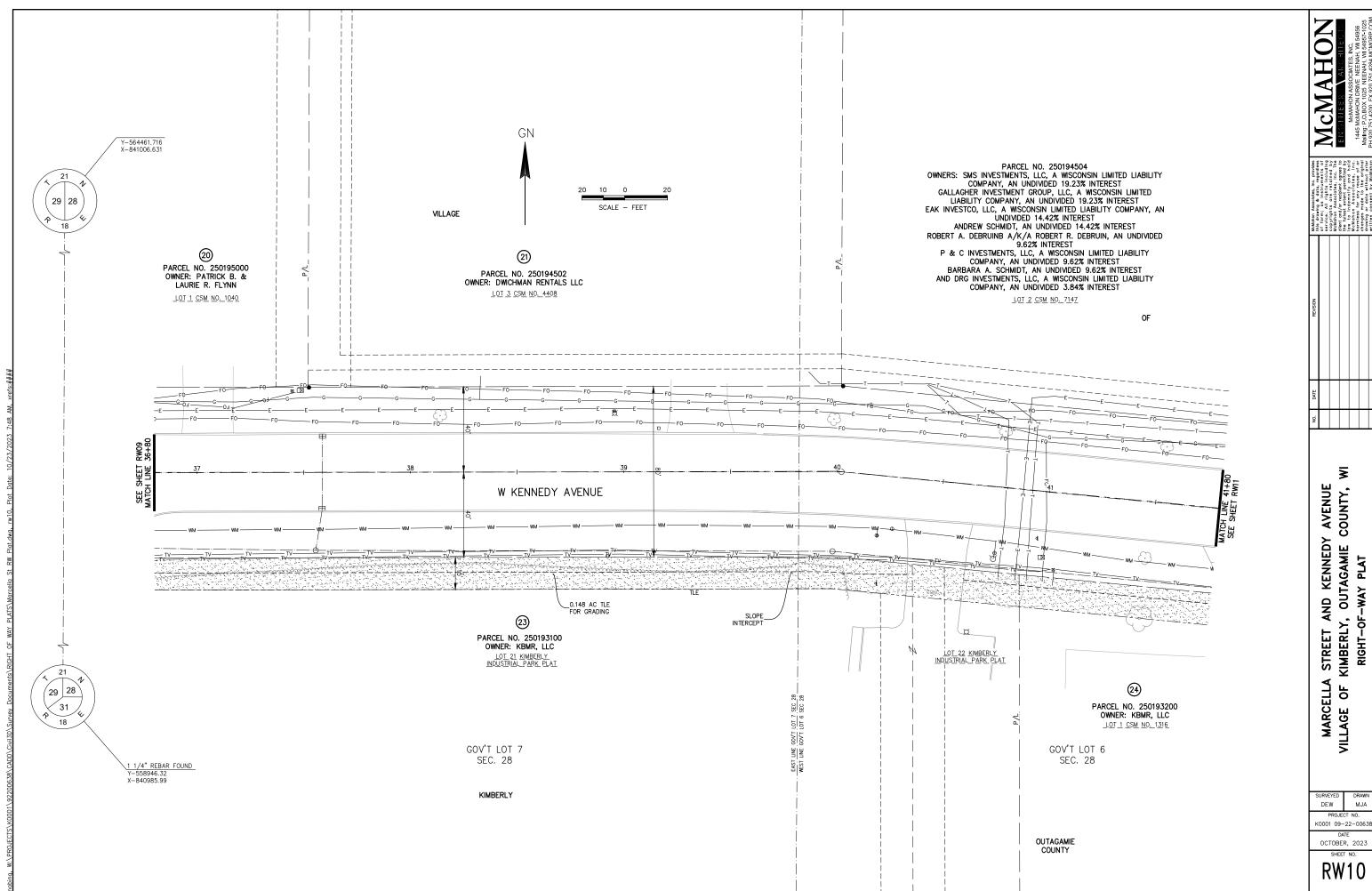
K0001 09-22-00638











MJA K0001 09-22-00638 OCTOBER, 2023

RW10

